rectors

THE

made

5,031.40 16.17

5,526,56

0,102.87

8,700.00

2,783.99

4,485.04

7,878.51

4,159.35

4,242.49

6,464.10 1,429.80

1.582.77

7,878.51 inty of

of the swear true to belief.

FER,

N OF

BANK OF T MT. S OF

, 1935: 813.84 ,021.86

,401.16 14.70 ,251.56

lvania. of the lemnly nent is wledge Cashier before, 1935. Public

₹,

ER, rectors

ON OF T OF MT. COR-BAR-LAN-FIRST

5,525.55 ,237.75 3,144.57 2.30 ,910.17

00.000


lvania. of the aly afnent is wledge

before , 1935.

, 1937.

ectors

Ten Thousand Visitors to New American Home in Rockefeller Center Applaud Time Saving Devices



By Alice Woods

washer, sink and refrigerator.

the kitchen of Future House showing electric

range, metal-topped cabinets, electric dish-

MEN like the kitchen of Future
House even better than do the light, Amodec divisible sofa and women, according to a check-up on second place in North sections in the fiving room in the fiving room with its cork floor, sunken ceiling in the fiving room with its cork floor.

States, France and England, who and clothes hamper, sink, mirror, towel inspected the low-priced house its first ten days of exhibition, women give third place to the large losets in the master's bedroom, and fourth place to the bathroom. wrie range, dishwasher, monel metal and sinks, and refrigerator. They examine the electrical gadgets, inguire as to the cost of operation and sinks. Women like it.


comment on the practicality of the ! black rubber floor.

Women delight in the living room

Second place in men's estimation visitors to the New American Home for Horticultural Hall, Rockefeller Center, New York City.


Of the ten thousand men and women from all parts of the United States. France and France and States and

Fall Invasion



When in need of Printing. (any-Stimulate your business by adverthing) kindly remember the Bulletin tising in the Bulletin.

SEEK DRIVERS' AID IN SAFETY CAMPAIGN



Pointing out that automobile manufacturers are putting every possible safety device into their cars, speakers at the 24th annual Safety Congress in Louisville stressed the necessity for sane driving in cutting down the accident rate. These four safety leaders have been examining a 1936 Buick that demonstrates twenty-three safety features built into the car. Left to right they are W. S. Knudsen, executive vice-president of General Motors, John E. Long, retiring president of the National Safety Council, Governor Harold G. Hoffman of New Jersey, and W. H. Cameron, managing director of the Council. This car will be displayed in New York at the General Motors Hall of Safety Exhibit in the Waldorf-Astoria during the National Automobile Show.

SHERIFF SALES - of -

REAL ESTATE!

To be held FRIDAY, NOVEMBER 15, 1935 At 2:00 O'clock P. M.

By virtue of several writs of Fieri Facias, Alias Fieri Facias and Levari Facias issued of the Court of Common Pleas Lancastaer County, Pa., and to me directed, I will expose to sale by public vendue or outcry in Court Room No. 2, at the Court House in the City of Lancaster, Pa., the following described real

5, situated on the north side of West Donegal Street, in the Borough of Mount Joy, County of January 13 feet and in depth 77 feet.

Seized and taken in execution as property of P. Franck Schock. Mount Joy, County of Lancaster and State of Pennsylvania, on which is erected a two and one-half story brick dwelling house with slate roof and a one-story brick attachment with slate roof, bounded and de-

scribed as follows to wit:

Beginning at a stake on the north side of West Donegal Street; thence along the north side of the same south 88 degrees west, 53 feet to a

round situated in the village of lorin, East Donegal Township, ancaster County, Pennsylvania, pon which is erected the western alf of a two and one-half story ame, double house. Containing in ont on the North side of Wood reet 26.25 feet and extending in epth of that width 130 feet to a rteen feet wide alley.

Said premises are more particurly described in mortgage dated ecember 1, 1924, given by Paul G. dley to the Union National Mt Bank and recorded in the Reder's office at Lancaster, Pa., in ortgage Book No. 257, Page 312. Seized and taken in execution as roperty of Paul G. Bradley. No. 3

All that certain parcel of land on

late of Daniel Hauenstein

late of Daniel Hauenstein.

Containing in front on said Frank Street 66 feet and extending in depth of that width 164 feet, and known as Nos. 33-37 Frank Street.

No. 2. All that certain lot or piece of land situated on the East side of Delta Street between Main Street and Cherry Alley in the Borough of Mount Joy, County of Lancaster and State of Pennsylvania, on which is erected 2½ story frame dwelling, garage andother buildings and bounded and described as follows, to wit:

On the North by property now or late of Henry G. Carpenter and Al
late of Daniel Hauenstein.

Containing in front on said Frank Street to the place of beginning.

or less to Elm Avenue; thence Eastward along the same 25 feet to the place of beginning.

2. All that certain lot of ground with two and one-half story brick nown as No. 1197 Elm Avenue extended in Lancaster Township, known as No. 1197 Elm Avenue.

Beginning at a point 455 feet two inches more or less West of the southwest containing 36.7 perches and a tract conveyed to William J. Steller April 14, 1927 and recorded in Deed Book F. 27 page 254 (william J. Steller April 14, 1927 and recorded in Deed Book F. 28 page 381 containing 39.27 perches and a tract conveyed to William J. Steller April 14, 1927 and recorded in Deed Book F. 27 page 254 (with a place of beginning.

2. All that certain lot of ground with two and one-half story brick not place of beginning.

2. All that certain lot of ground with two and one-half story brick not place of beginning.

2. All that certain lot of ground with two and one-half story brick not place of beginning.

2. All that certain lot of ground with two and one-half story brick not place of beginning.

2. All that certain lot of ground with two and one-half (18½) feet and extending in a southwardly direction along the search on the Steller April 14, 1927 and recorded in Deed Book F. 27 page 254 (william J. Steller April 14, 1927 and recorded in De

nineteen (119) perches, more or less, bounded and described as fol-

south 88 degrees west, 53 feet to a stake; thence north 2 degrees west, 96 feet to a stake on the south side of an alley 14 feet wide; thence along the south side of the same, south 76 degrees east, 55 feet to a stake; thence by property now or late of Annie H. Nissly, south two degrees West, eighty perchastake; thence by property now or late of Annie H. Nissly, south two degrees West, sixty-seven and nine degrees West, sixty-seven ches to a post; thence by said lands now or late of Hopkins South thirty-six perches to a post; thence continuing by said lands South nineteen and one-half degrees East, fifty and eight-tenths perches to a poplar tree; thence continuing by said lands South seven and one-fourth degrees East, forty-six and five-tenths perches to an old stump; thence by lands now or late of Alexander Stephenson and the said Rebecca Wright, South sixty-five and one-fourth degrees West, nine-ty-five and five-tenths perches to a stump; thence by lands now or late of Stephenson and the said Rebecca Wright, South sixty-five and one-fourth degrees West, nine-ty-five and five-tenths perches to a stump; thence by lands now or late of Stephenson and the said Rebecca Wright, South sixty-five and one-fourth degrees West, nine-ty-five and five-tenths perches to a stump; thence by lands now or late of Stephenson and the said Rebecca Wright, South sixty-five and one-fourth degrees West, nine-ty-five and five-tenths perches to a stump; thence by lands now or late of Stephenson and the said Rebecca Wright, South for-ty-tree degrees West, five and one-half degrees East, forty-six and five-tenths perches to a stump; thence by lands now or late of Stephenson and the said Rebecca Wright, South sixty-five and one-fourth degrees West, nine-ty-five and five-tenths perches to a stump; thence by lands now or late of Stephenson and the said the property of Annie E. Stehman and Harry C. Stehman, her husband.

NO. 13

All that certain lot of ground with a two and a half story frame dwelling house, a large brick Garage and other improvements thereon, situated in the West Ward of Rebecca Wright, South sixty-five and one-fourth degrees West, nine-ty-five and five-tenths perches to a stump; thence by lands now or late of Alexander Stephenson and the said the property of C. Reese Eaby, mort-gager with notice to Stephen F. Spece, deceased, Fannie Spece, Roy Spece, Sarah Spece, Earl Richard for Stephenson and taken in execution as the property of C. Reese Eaby, mor

garage andother buildings and bounded and described as follows, to wit:

On the North by property now or late of Henry G. Carpenter and Alta H. Carpenter, on the South by Cherry Alley, on the East by property now or late of the estate of Christiana Nissly, deceased, and on the West by Delta Street.

Containing in front on Delta Street 73 feet and in depth 77 feet.

Seized and taken in execution as property of P. Franck Schock.

NO. 8

All that certain tract or parcel of land, situated on the East side of ty and the property of George E. Schaeffer, Jr., adjoining on the East ty of South Queen Street, and Andrew Streets, in the city of Lancaster, Pa., on which is erceted a two story frame dwelling house and known as No. 457 S Queen Street.

Seized and taken in execution as property of P. Franck Schock.

NO. 8

All that certain tract or parcel of land, situated on the East side of South Queen Street, between Hazer thence Westward along same 25 feet 4½ inches more or less to Elm Avenue 113 feet of land in Drumore Township, Lancaster County, in the State of Pennatics and President Avenues! thence South Queen Street, of Lancaster, Pa., on which is erceted a two story frame dwelling house and known as No. 457 S Queen Street.

Seized and taken in execution as the property of John Shank also the pr

ess, bounded and described as fol-ows:

All that certain lot of ground, property of Daisy M. Detterline and with a Two story brick dwelling Howard W. Detterline, her hus-house thereon erected, No. 131 Nev-band. lands now or late of Rebecca in Street, in Lancaster City, Penn-Wright and James M. Hopkins, sylvania.

half perches to the place of beginning
Seized and taken in execution as property of Clare D. Wilson, and William O. Donell, Mortgagor and William O. Donell, Mortgagor and real owners.

With Southwardy 2002 feet to Southeastern side of Green Street between Southeast Avenue and Christian Street.

Beginning at the corner of Green Street and on the West by Henry Street and on the West by Henry Street and on the West by Henry Street and southeast Avenue, thence extending Southwestward along the

or less to Elm Avenue; thence East- corded in Deed Book F. 27 page 254 south of the southwest of

Seized and taken in execution as

Seized and taken in execution as property of Christian M. Swarr and Florence M. Swarr, his wife.

D. F. SHUMAN,

Sheriff

Why Get Nights? THIS 250 BLADA LAXATIVE

burities and he irregu-t buchu, tablets bladder can cause scanty flow, fre-quent desire, burning or backache. In our days if not pleased any druggist will refund your 25c. E. W. GARBER,

Advertise in The Bulletin



PRESTIGE!

YOUR business is often judged by the kind of printed matter you send through the mails. We're experts in Job assire you

erate prices.



